

The Climate Update A monthly newsletter from the National Climate Centre

Wet in the south of the North Island, and in Bay of Plenty, Taupo, Wanganui, and around Christchurch; dry over much of the South Island. Near average temperatures in many regions. Cool spots in Otago and western Northland.

Outlook for September to November – normal or below normal rainfall; warmer than normal conditions likely in the east of the North Island. River and stream flows – a tale of two islands: high flows in the north and low flows in the south.



New Zealand climate in August

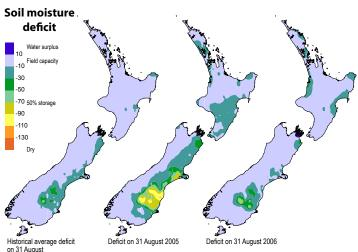
August rainfall was well above normal in southern parts of the North Island, including Wanganui, Kapiti, Wellington, Wairarapa, and also around Christchurch. In contrast, most of the rest of the South Island was drier than normal.

Air temperatures were near average in most regions, with both warm and cool spots in Otago, and cool conditions in the west of Northland. The national average temperature of 8.8 °C was 0.2 °C above the 1971–2000 normal.

For more information on the climate in August 2006, visit the climate summaries page at www.niwascience.co.nz/ncc/cs/mclimsum_06_08

Soils remain wet

Soils are at normal soil moisture levels in most places, although some parts of Otago were slightly drier than normal at the end of the month.



Water balance in the pasture root zone for an average soil type, where the available water capacity is taken to be 150 mm.

The North Island was drier in the north

and wetter in the south and east than

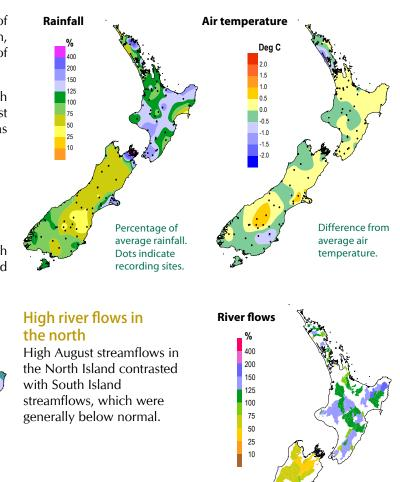
was predicted. Mid to north Canterbury

received normal to above normal rain

as predicted, but elsewhere in the South

Island it was drier than expected.

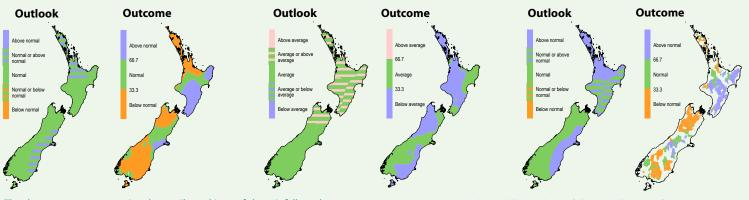
June to August – the climate we predicted and what happened



Percentage of average August river and stream flows at monitored catchments. NIWA field teams, regional and district councils, and hydropower companies are thanked for providing data.

River flows

North Island stream flows were normal or below normal in the north and above normal elsewhere. South Island stream flows were normal to above normal, as predicted, in Canterbury and below normal elsewhere.



Air temperatures were mostly lower

than expected, apart from near normal

temperatures, as predicted, in parts of

the east and south of the North Island,

and the east and southwest of the South

Air temperature

Island.

The three outcome maps give the tercile rankings of the rainfall totals, mean air temperatures, and mean river flows that eventuated from June to August, in comparison with the forecast conditions.

As an approximate guide, middle tercile rainfalls typically range from 80% to 115% of the historical normal, and middle tercile temperatures range about the average by plus or minus 0.5 °C.

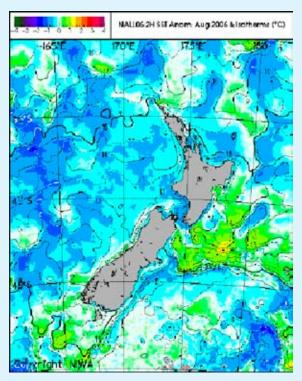
Rainfall



Global setting and climate outlook

Sea surface temperatures around New Zealand

SST anomalies in the New Zealand region were near 0.0 °C in August (+0.3 °C in July), with a June to August average of +0.2 °C. Positive anomalies existed east of New Zealand, while temperatures were below normal in the mid and eastern Tasman Sea. SSTs in the New Zealand region are expected to remain below average in the Tasman, but above average east of the country.



Difference from normal August surface temperatures in the seas around New Zealand.

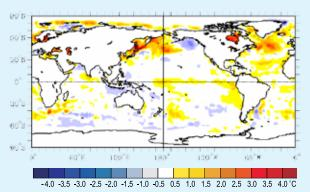
Outlook for September to November 2006

Circulation patterns for spring 2006 are for above average sealevel pressures in the Tasman Sea and over the North Island, with more southwesterly winds than usual over the South Island.

Air temperatures are likely to be average in all regions, but average or below average in the west of the South Island and above average in the east of the North Island. There is a slightly higher chance than normal of frosts in early spring.

Weak El Niño may develop by year-end

Sea surface temperatures are above average across the equatorial Pacific, up to +1 °C in places, and, if this situation persists, a weak El Niño will be established in the coming three months.

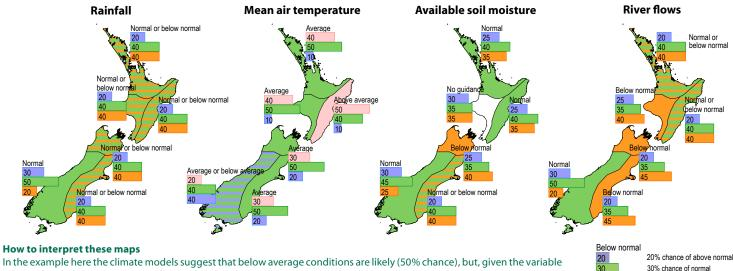






Monthly values of the Southern Oscillation Index (SOI), a measure of the changes in atmospheric pressures across the Pacific, and the three-month mean (black line). The SOI has remained consistently negative the past 3 months, with a value of -1.8 for August, and -1.1 for the June to August mean.

Spring rainfalls are likely to be normal or below normal in all regions, but normal in the west of the South Island. Soil moisture levels are expected to be below normal in the north of the South Island, normal or below normal in the east of the South Island, and normal elsewhere. Normal or below normal stream flows are expected in all regions, except in the west of the South Island, where normal stream flows are likely.



nature of the climate, the chance of normal or above normal conditions is also shown (30% and 20% respectively).

50% chance of below normal

N-IIVA Taihoro Nukurangi

Web access to the National Climate Database

http://cliflo.niwa.co.nz/

NIWA's National Climate Database provides an archive for thousands of weather and other environmental measurements made around New Zealand every day. The database contains daily, hourly, 10 minute, and monthly observations and summaries of data, including rainfall, wind, temperature, soil moisture, solar radiation, and humidity.

The web interface, 'CliFlo', is designed to help public users of the climate data to navigate the complex array of data tables, types, and sources in the database to extract the data of their choice. The hub of the system is the Database Query form, with a sequence of steps that customises and runs data queries, and saves them for use again later if required.

	to how the CMIN Home			
0	phone CD			
		All install (personal solid of she ment AMES)		
	lation by 6	Arry shelping many month of shelp		
	(Da	(NC nem		
	nd atation using: [2]			
. 6	FIG BEARDON WEITIGE L. 4			
e		- petas		
		- Fertain		
	Station Rever (Fabers) = 3 Vicingto Referente Rander (Pelersting	Frien		
	Matters Renner (Felters) o ja Vestropo Hotevoris Render (Felters) o ja E14307	Section		
	Malan Baran (fulen) og Velenjog Belansk Rander (fulen) og E1430 Agent Bander (funter) og 344	=		

The National Climate Database	NULVA Taihoro Nukurangi Pelip (Rome (Subscription) (9997) General Frida (Name) Subscription			
Database Query Ledes settings Preven	Send Query		hom incom	
1. Detatype				
select datatype(x)	Manage D	Rend	we All Datatopes	
Selected datatype(s) Specify options			Remove datatype	
Please choose a datatype using the "select datatype(s)" button	abore.			
2. Location				
choose station(s) (based on "updated" datatypes above)	leat uses station(s)	· Manage	0	
Station agent number(s)	2825			
	294604			
3. Date time				
0	last uses date 💌	etenage 📦		
Start date (yyyy mm dd hh)	2005 05	20 100		
End slade (yyyy men dd hês)	2005 10	23 00		
6. Format		and the second second		
0	leaf used formal 💌	Manage 🕑		

Once a user has logged into the website, there are four essential steps in building the data query:

- 1. Select the data type for example, hourly or daily rainfall data, or monthly evapotranspiration. A number of data types can be selected at the same time.
- 2. Choose one or more observing stations for which the above data types are available. Searches can be done using a range of station properties, such as the name of the location, geographic location, and whether all or just some of the data are obtainable. A number of stations can be used in the subsequent query.
- 3. Nominate the date range for which data are required.
- 4. Design the output format the data can be transferred with different time and file formats.

Once these four steps are complete, the query can be saved and submitted.

For most new users it takes some practice to become familiar with the functionality of the web page. To help with this, CliFlo has online context sensitive help, and a free facility to experiment with data from Reefton.

New users are welcome to browse registration and subscription information online or contact cliflo@niwa.co.nz for further information.





Notice of copyright: The contents of The Climate Update may not be copied or reproduced without the prior consent of NIWA. Please contact the Editor.

Shades of spring. High soil moisture levels and rising temperatures will soon kick-start much needed pasture growth.

Cover photo: Alan Blacklock

The Climate Update is a monthly newsletter from NIWA's National Climate Centre, and is published by NIWA, Private Bag 14901, Wellington. It is also available on the web. Comments and ideas are welcome. Please contact Alan Porteous, Editor Email: ncc@niwa.co.nz Phone: 0-4-386 0300. Visit our webpage: www.niwa.co.nz